

Victoria Square

Retail/Office Space Available



1720 & 1780 S. Woodland Blvd., DeLand, FL 32720

Property Details:

Total Space Available	4,880 SF
Rental Rate	TBD
Min. Divisible	1,880 SF
Max. Contiguous	3,000 SF
Property Type	Retail
Year Built	1990

Traffic Count 68,651 AADT

Zoning Description PD (Planned Development)

Spaces:

Suite	Space Available	Min Divisible	Max Contiguous	Price	Date Available	Description
1720	3,000 SF	3,000 SF	3,000 SF	Call fo Pricing	,	Retail/Office
1780	1,880 SF	1,880 SF	1,880 SF	Call fo Pricing	,	Retail/Office

Location Description:

- Traffic Count of 68,651 AADT (Corner of Taylor Rd. & South Woodland Blvd.)
- Nearby Tenants include Wawa, Gator's Dockside Restaurant, UPS Store, Pinch A Penny, Dollar Tree, & Future Home to State of the Art 18,000 SF Pickleball Wellness Center
- 2023 estimated average household income: \$83,678
- 2023 estimated population within 3 miles: 44,992
- 2023 estimated households within 3 miles: 16,784
- Estimated daytime population within 3 miles: 40,972

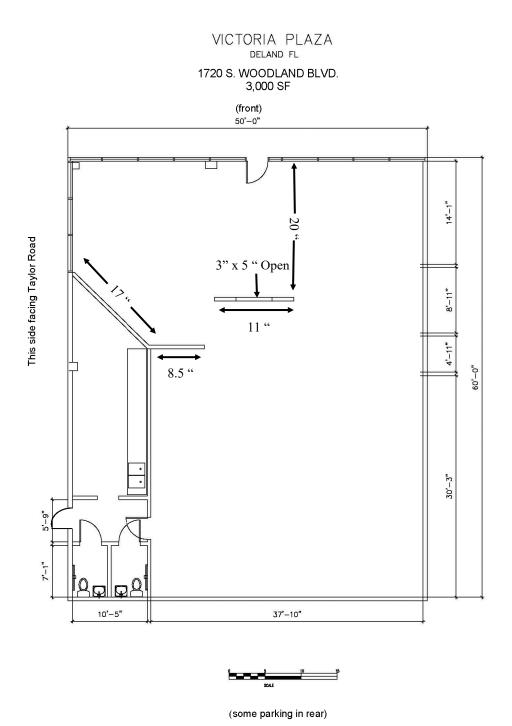


Commercial Sales & Leasing | Property Management | Project Development | Acquisitions & Dispositions | Construction Services Southeastern Realty Group, Inc. - 933 Lee Road Suite 400 - Orlando, FL 32810 - 1: 407-629-5595 - 1: 407-645-2035

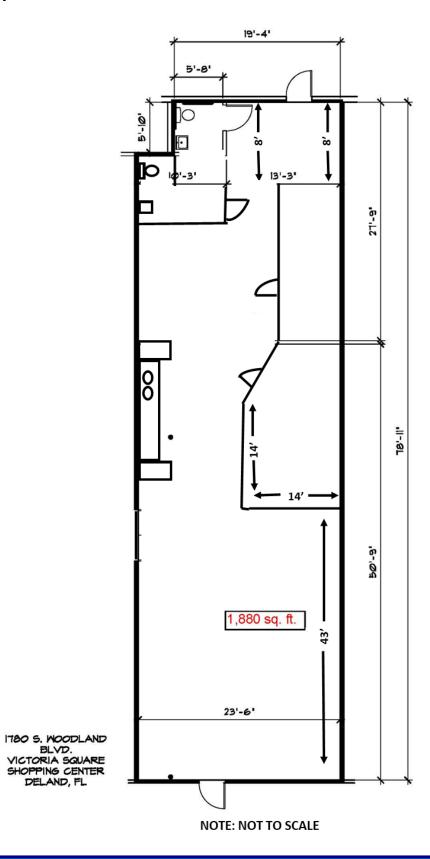
DeLand Area Retail Map:



Floor Plan:



Floor Plan:



Southeastern Realty Group 933 Lee Road, Suite 400, Orlando, Florida 32810 407-629-5595 phone, 407-645-2035 fax Visit our website at www.southeasternrealty.com



Victoria Square

Retail/Office Space Available



1750 S. Woodland Blvd., DeLand, FL 32720

Property Details:

Total Space Available	17,106 SF
Rental Rate	TBD
Min. Divisible	17,106 SF
	4- 400 0-

Max. Contiguous 17,106 SF **Property Type** Retail

Year Built 1990

Traffic Count 68,651 AADT

Zoning Description PD (Planned Development)

Spaces:

Suite	Space Available	Min Divisible	Max Contiguous	Price	Date Available	Description
1750	17,106 SF	17,106 SF	17,106 SF	Call fo		Retail/Office

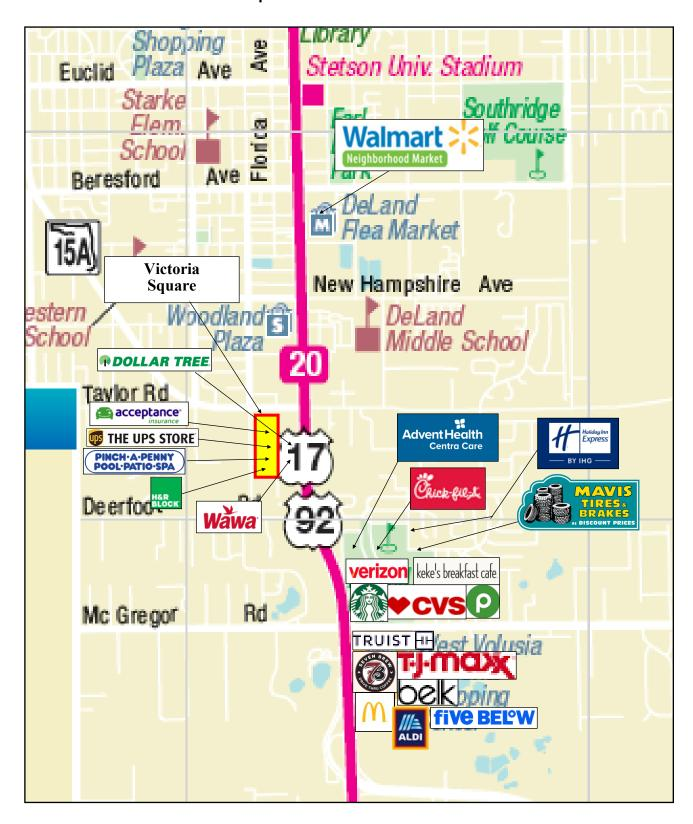
Location Description:

- Traffic Count of 68,651 AADT (Corner of Taylor Rd. & South Woodland Blvd.)
- Nearby Tenants include Wawa, Gator's Dockside Restaurant, UPS Store, Pinch A Penny, Dollar Tree, & Future Home to State of the Art 18,000 SF Pickleball Wellness Center
- 2023 estimated average household income: \$83,678
- 2023 estimated population within 3 miles: 44,992
- 2023 estimated households within 3 miles: 16,784
- Estimated daytime population within 3 miles: 40,972

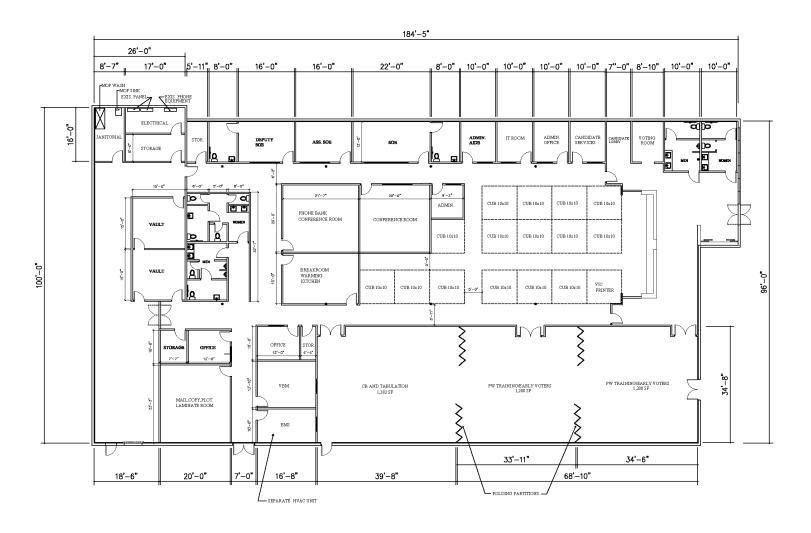


Commercial Sales & Leasing | Property Management | Project Development | Acquisitions & Dispositions | Construction Services Southeastern Realty Group, Inc. - 933 Lee Road Suite 400 - Orlando, FL 32810 - t: 407-629-5595 - f: 407-645-2035

DeLand Area Retail Map:



Floor Plan:



1750 S. Woodland Blvd. Deland, FL 32720 17,106 SF